

Working Group Report: Facilities Planning

Jonathan McCann, William Clarkson



- Meltzer Center/SCAN Construction Updates
- Signage and Wayfinding




Meltzer Center/SCAN Construction Update

Meltzer Center Updates

- The groundbreaking was held on March 1st.
- The main civil permit has not yet been received.
- The geothermal well field drilling permit has been received and work is nearing completion.
- The permit for constructing the new connector pathway in Bender Arena has been received and work is underway.
- The permit for demolition of SCAN has been received and work is nearing completion.
- Civil and site construction activities will begin as soon as possible.*
 - *Final dates TBD and pending release of required permits




Geothermal Well Field Construction






Bender Arena Connector Construction





SCAN Demolition





Before After

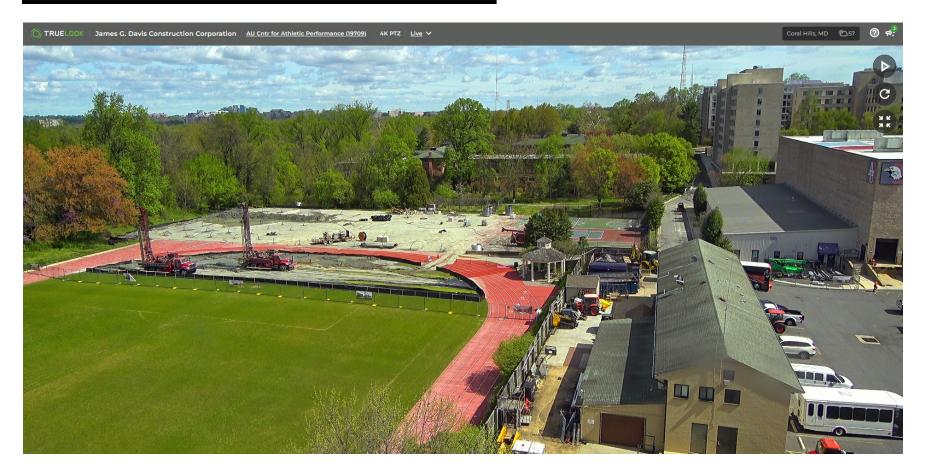
DC Holiday Work Hours

- Juneteenth National Independence Day: Wednesday June 19, 2024
- Indigenous Peoples' Day: Monday October 14, 2024
- Veterans Day: Monday November 11, 2024
- MLK's Birthday: Monday January 20, 2025
- Washington's Birthday: Monday February 17, 2025
- DC Emancipation Day: Wednesday April 16, 2025
- Juneteenth National Independence Day: Thursday June 19, 2025
- Indigenous Peoples' Day: Monday October 13, 2025
- Veterans Day: Tuesday November 11, 2025

Next Step: Request formal ANC letters and submit to DOB.



NEWConstruction Camera



Construction Updates and Camera

To Sign-Up for Construction Updates



Or go to

http://tinyurl.com/MOutreach

To Access
Construction Camera



Or go to

https://app.truelook.cloud/dashboard/ 17155/20394/live?code=d8u0rf2zdjirw b8u0sxgm7712



Signage and Wayfinding

Design



Campus Map with QR code, to provide global spacial context of the Campus.

PH1-Building ID

Identify building/space at key entry points. Select cases identify secondary destinations. (ex. parking access)

Identify key vehicular & pedestrian access arrival points.

PH2-Parking ID Identify key vehicular parking arrival points. PH3-Primary Directional

Direction giving to key destinations.

PH3-Secondary Directional & Relay ID

Direction giving to key destinations ("relay" landmarks, buildings & outdoor spaces). Select cases identify "relay" landmark.

PH4-Street ID Identify key roads.

Lydecker Way & Tunnel





